## Figures

90

"This page has been left blank intentionally"



PROJECT ID \$3017805 CREATED BY TO LAST MODIFIED TO 18 12 2009

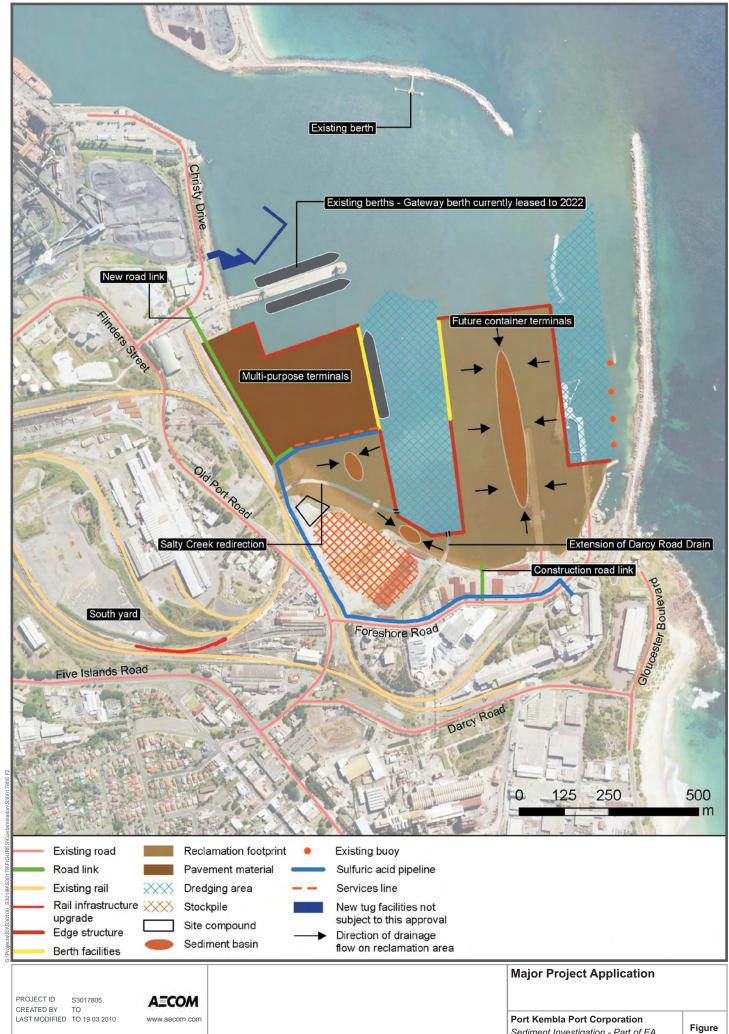
AECOM does not warrant the accuracy or completeness of information displayed in this map and any person using it does so at their own risk. AECOM shall bear no responsibility or liability for any errors, faults, defects, or omissions in the information.

**AECOM** www.aecom.com 0 300m

Port Kembla Port Corporation
Sediment Investigation - Part of EA

for Outer Harbour Redevelopment
Port Kembla NSW 2505

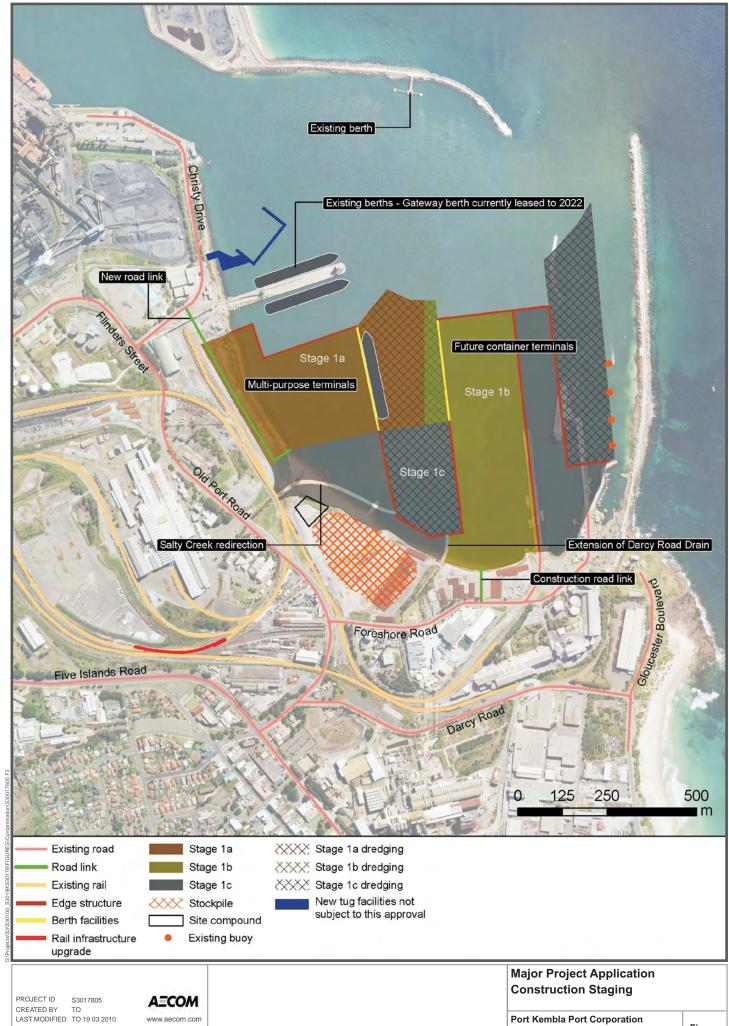
Figure F1



AECOM does not warrant the accuracy or completeness of information displayed in this map and any person using it does so at their own risk. AECOM shall bear no responsibility or liability or any errors, faults, defects, or omissions in the information.

Sediment Investigation - Part of EA for Outer Harbour Redevelopment Port Kembla NSW 2505

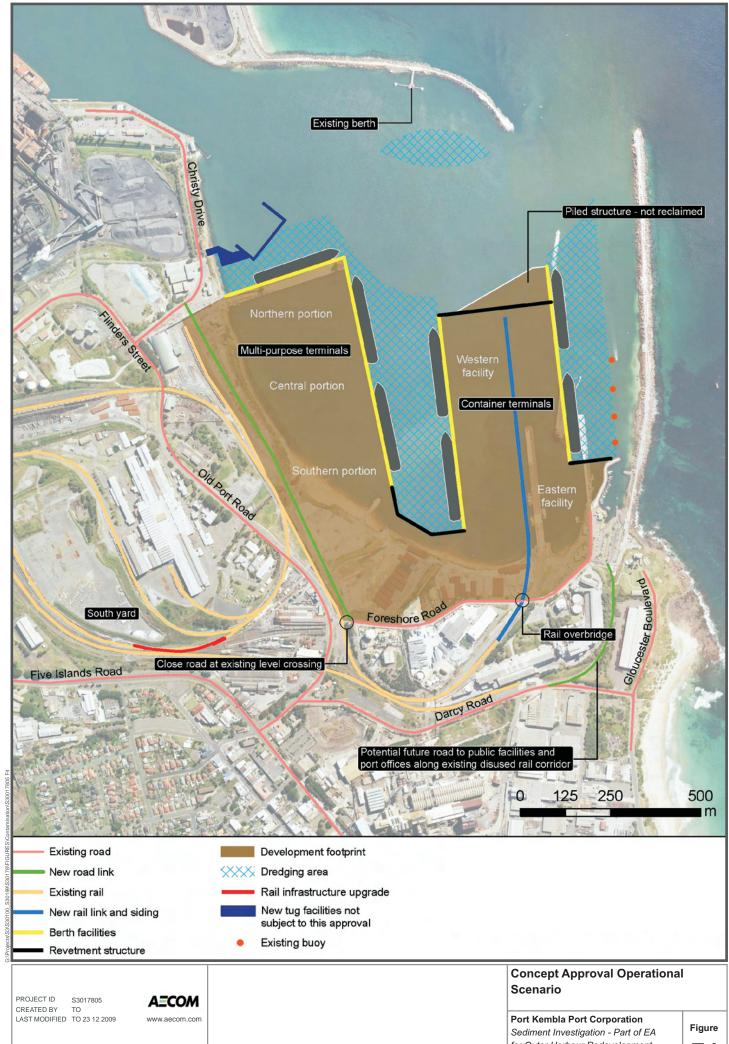
F2



AECOM does not warrant the accuracy or completeness of information displayed in this map and any person using it does so at their own risk. AECOM shall bear no responsibility or liability or any errors, faults, defects, or omissions in the information.

Sediment Investigation - Part of EA for Outer Harbour Redevelopment Port Kembla NSW 2505

Figure F3



AECOM does not warrant the accuracy or completeness of information displayed in this map and any person using it does so at their own risk. AECOM shall bear no responsibility or liability or any errors, faults, defects, or omissions in the information.

for Outer Harbour Redevelopment Port Kembla NSW 2505

F4