

Stamford Grand North Ryde



Department of Planning 29 June 2010

01 Introduction (JBA + SPS)

Team

- Stamford Property Services Development Manager
- JBA Statutory Planning
- AJ+C Urban Design and Architecture

Project

- Background to the project
- 02 Local Context (AJ+C)
- Site Location
- Capacity for change
- Future Context Height
- DCP Urban Structure Built Form
- Opportunities for Access and Movement to the site

03 Site Context (AJ+C)

- Opportunities and Constraints
- 04 Indicative Proposal (AJ+C)
- Site Plan
- North Elevation
- Section
- 05 Summary (JBA)

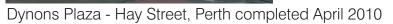






161 Kent Street - Stamford Marque completed 2006







Cosmopolitan Centre - Stamford Cosmopolitan - Double Bay completed 2010 Stamford on Kent (Caltex House) completed 2000











Stamford Residences - Gloucester Street, The Rocks completion due mid-2011


















| Site Ar | ea: 2.66 ha |
|---------|---|
| FSR: 2 | .5:1 |
| GFA: 6 | 5,150 sqm |
| Apartm | nents: 560 |
| Awards | S: |
| 1999 | Australian Institue of Architects President's Award |
| 1999 | Property Council of Australia Leading Urban Design Award |
| 1998 | Urban Design Institute of Australia |

Urban Redevelopment Award

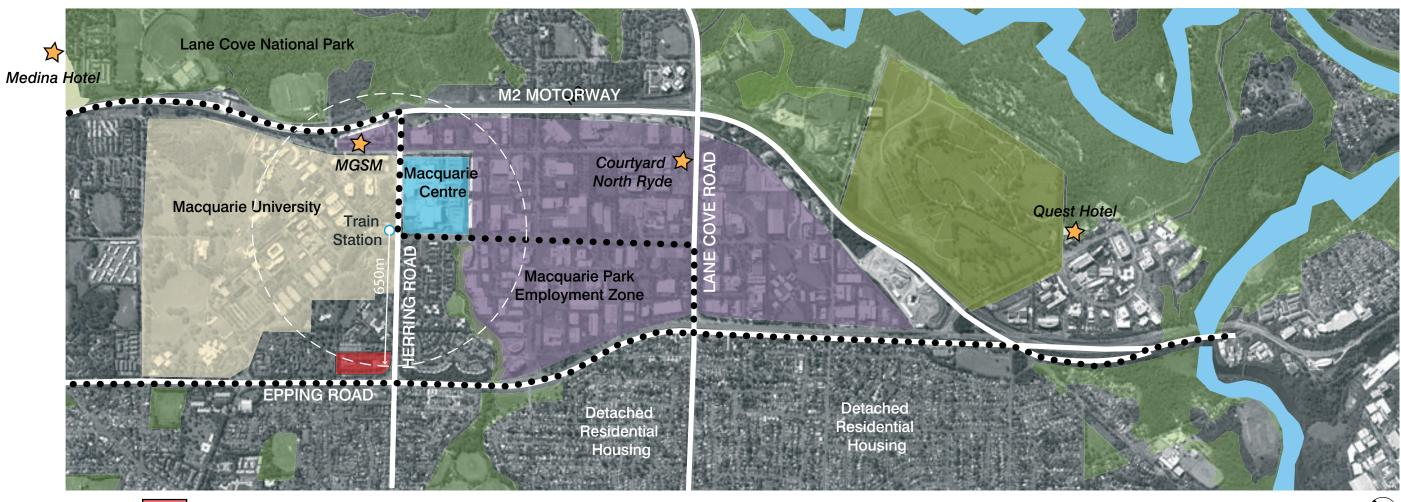
Moore Park Gardens





Finalist Woodhead Award for Mixed Use Development





The Site

• • • • Bus routes

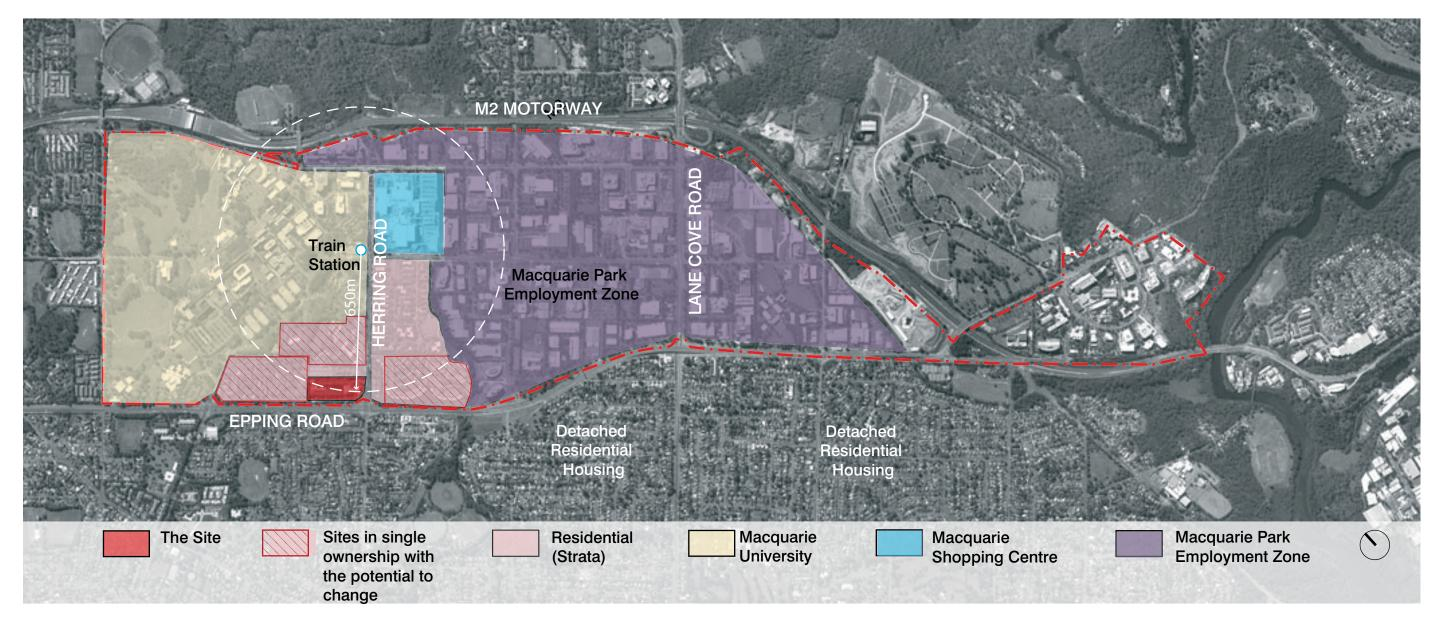
Accommodation

SITE LOCATION



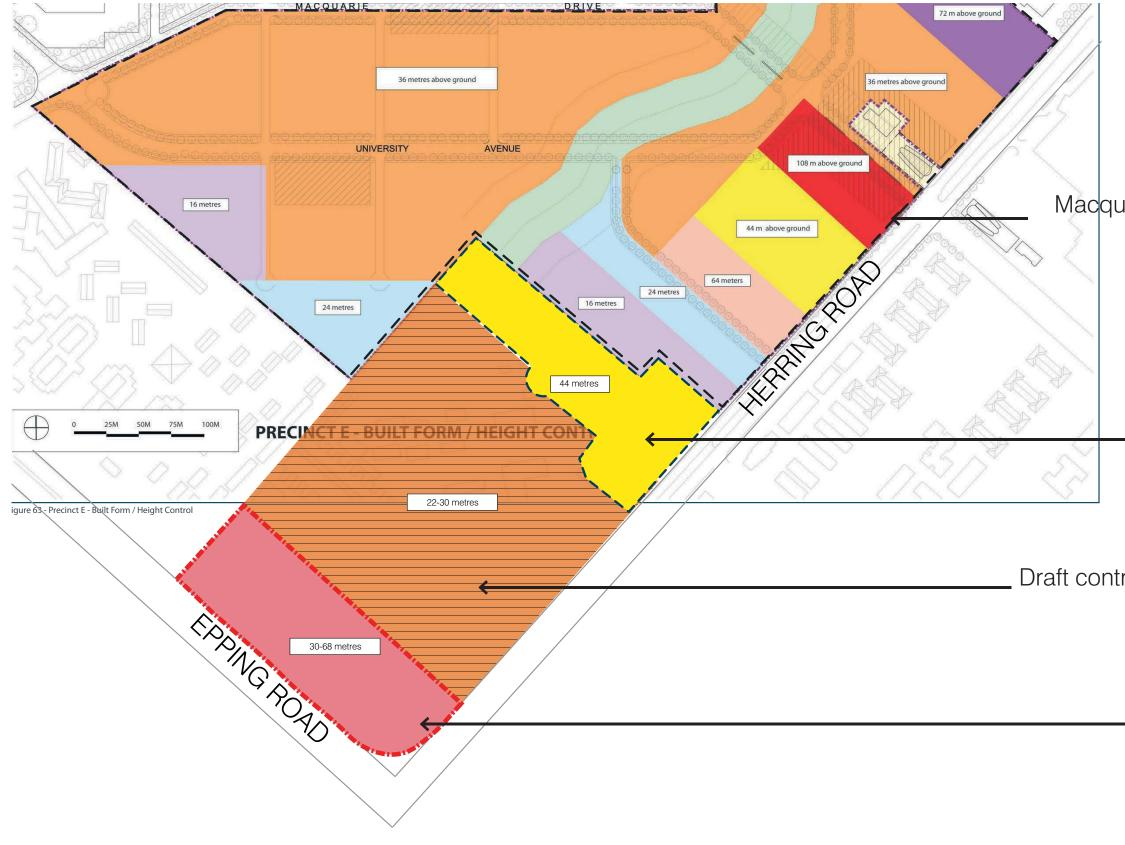


LOCAL CONTEXT CAPACITY FOR CHANGE





LOCAL CONTEXT FUTURE CONTEXT - HEIGHT



Macquarie University Concept Plan approved heights

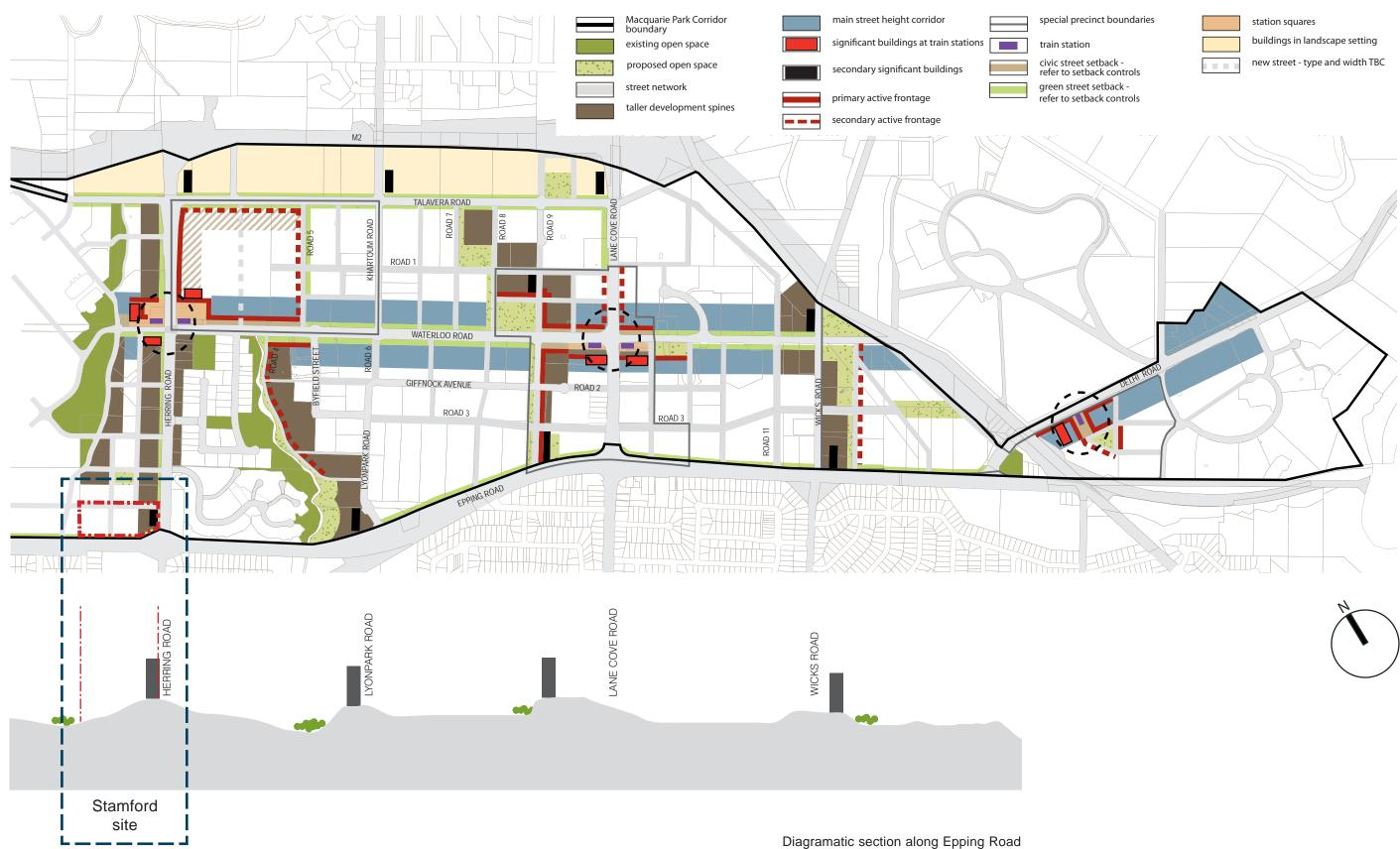
Lodged Part 3A

Draft controls Ryde LEP Amendment 1

Stamford Site showing proposed heights by applicant



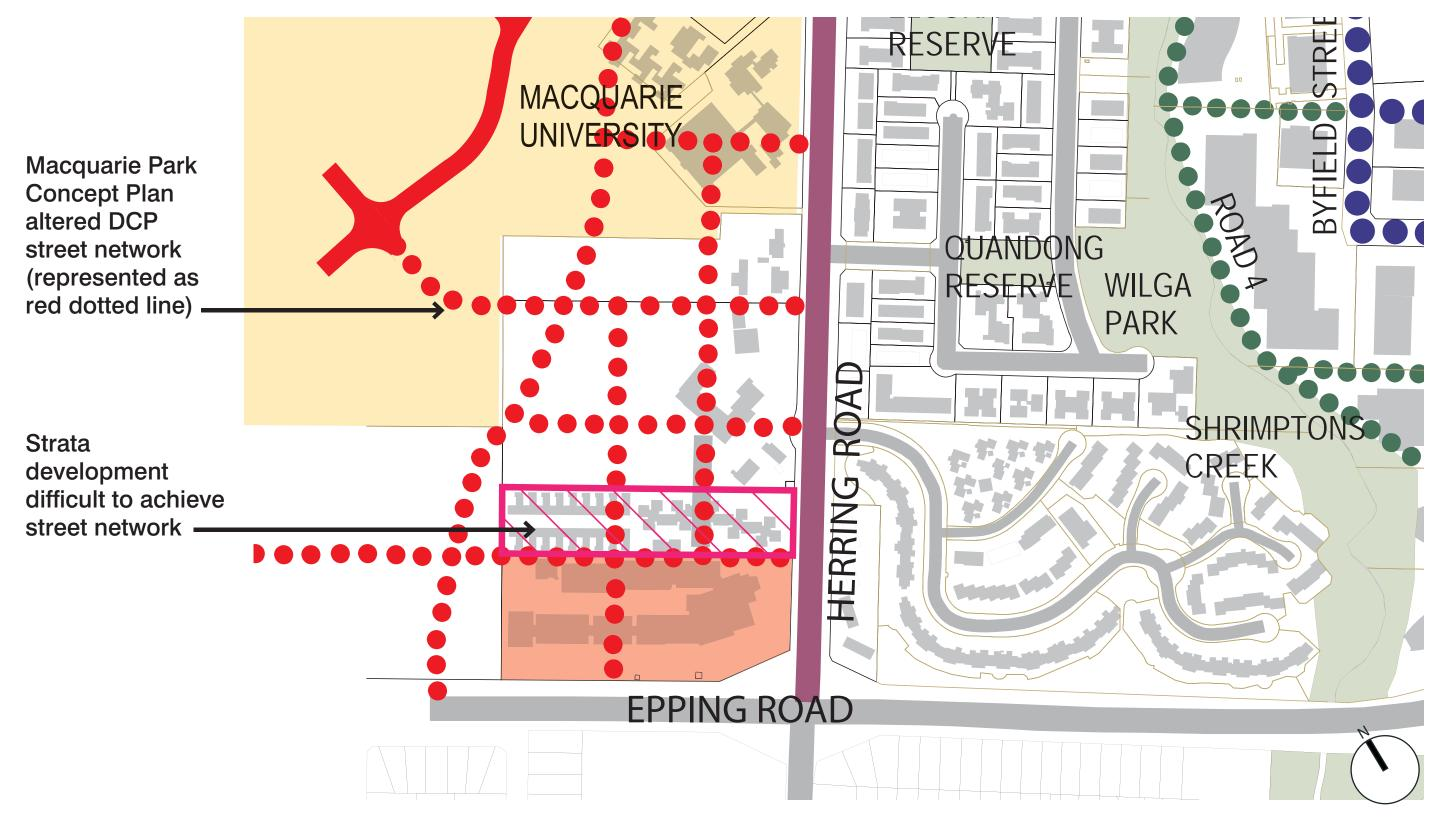
LOCAL CONTEXT **DCP URBAN STRUCTURE - BUILT FORM**





LOCAL CONTEXT RIE PARK CORRIDOR DCP

ACCESS & MOVEMENT - MACQUARIE PARK CORRIDOR DCP





SITE CONTEXT OPPORTUNITIES & CONSTRAINTS



Key



Circulation **Existing Streets** Street Noise Impacts Potential New Streets Site Access **Future DCP Street**



Landform **Existing Trees** •••••• Site Slope Direction



Site Edges Landscaped Street Setbacks Potential Streetscape Potential Communal Open Space Potential Plaza with Cafe



Built Form Adjacent Building Edges Potential Corner Landmark Potential Development Zone

Mid-Winter Shadow

- 12pm
- 12 storey height along Epping
- 22 storey height on corner



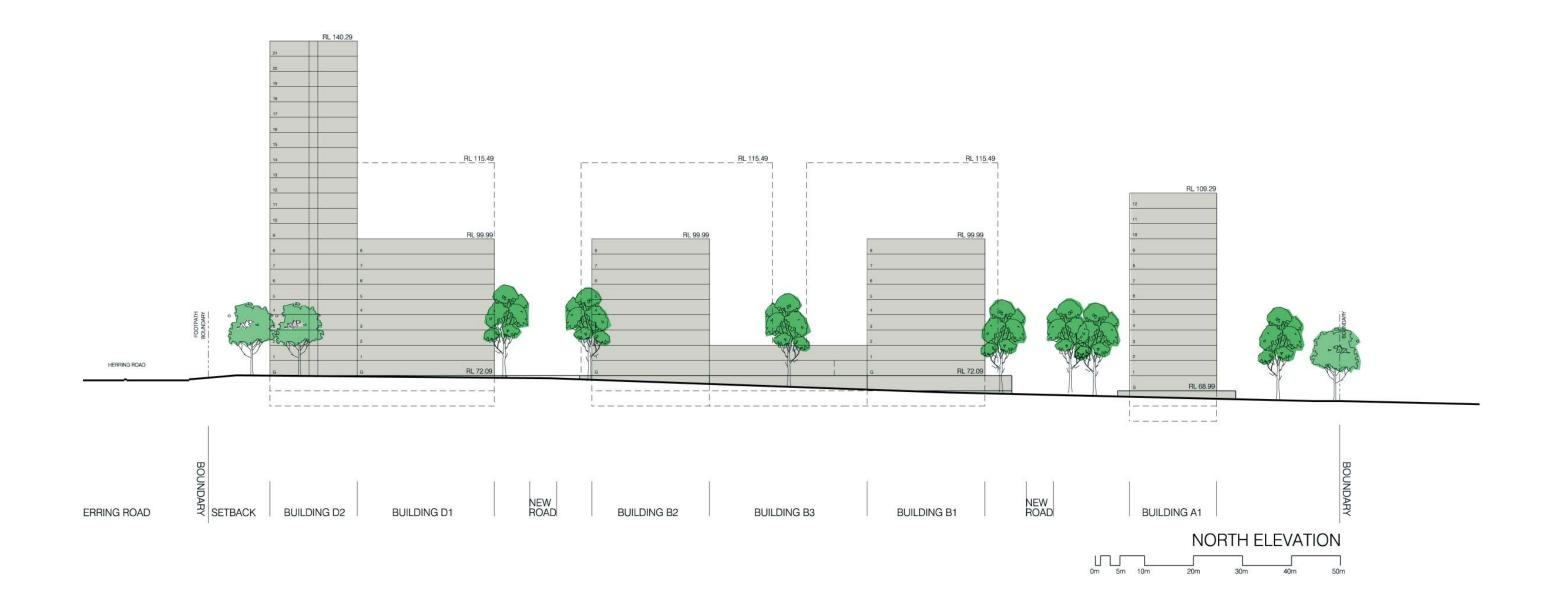


INDICATIVE PROPOSAL - PLAN





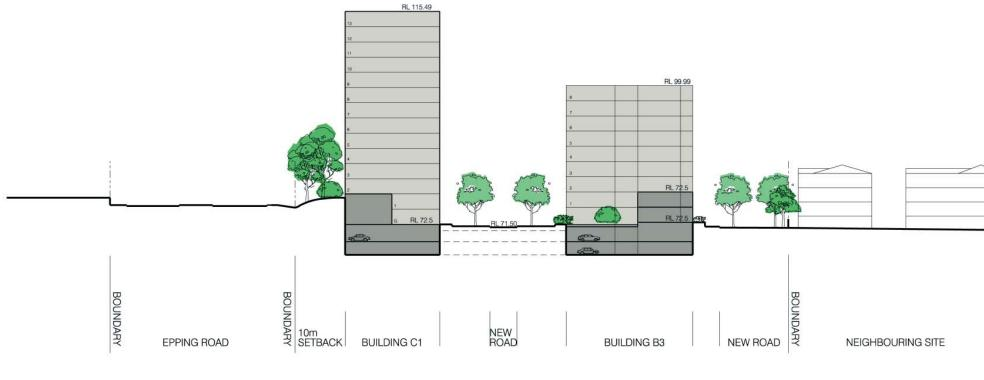
INDICATIVE PROPOSAL - ELEVATION







INDICATIVE PROPOSAL - SECTION



0m 5m

