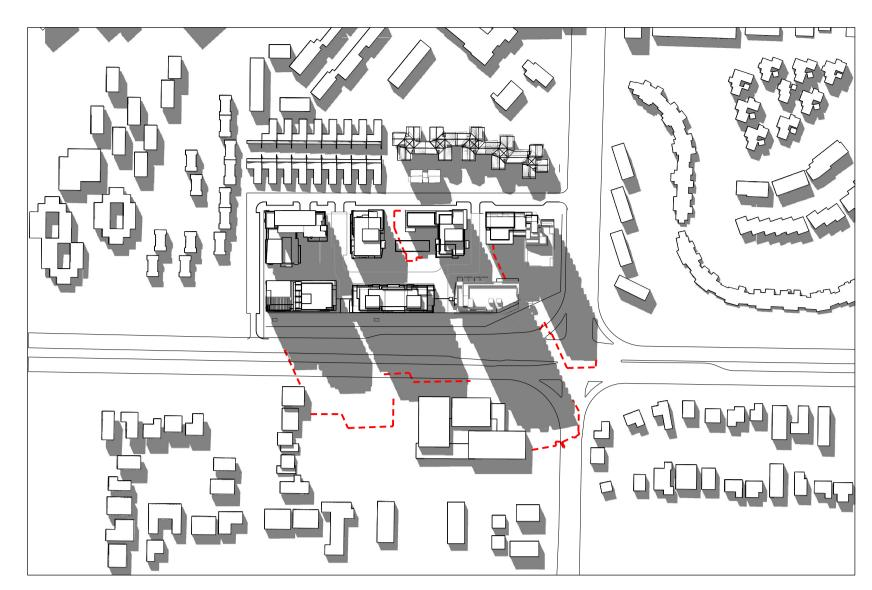
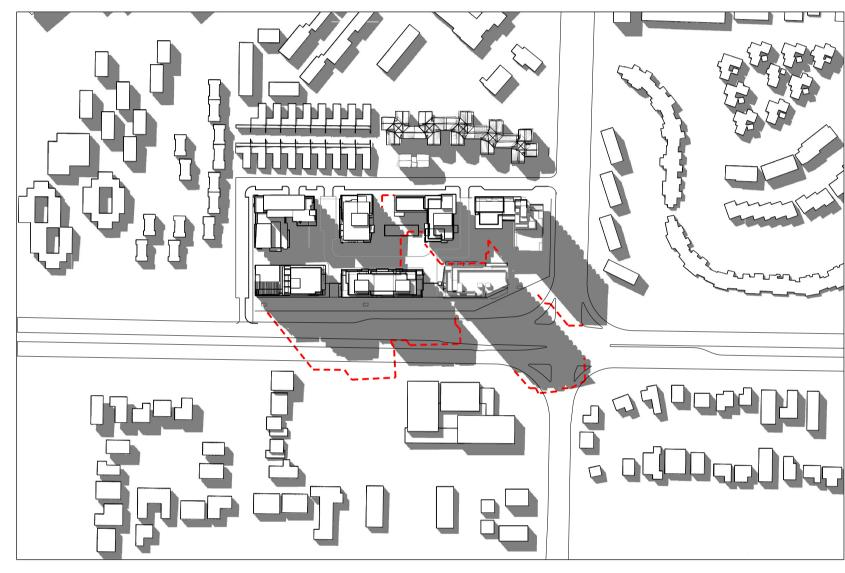




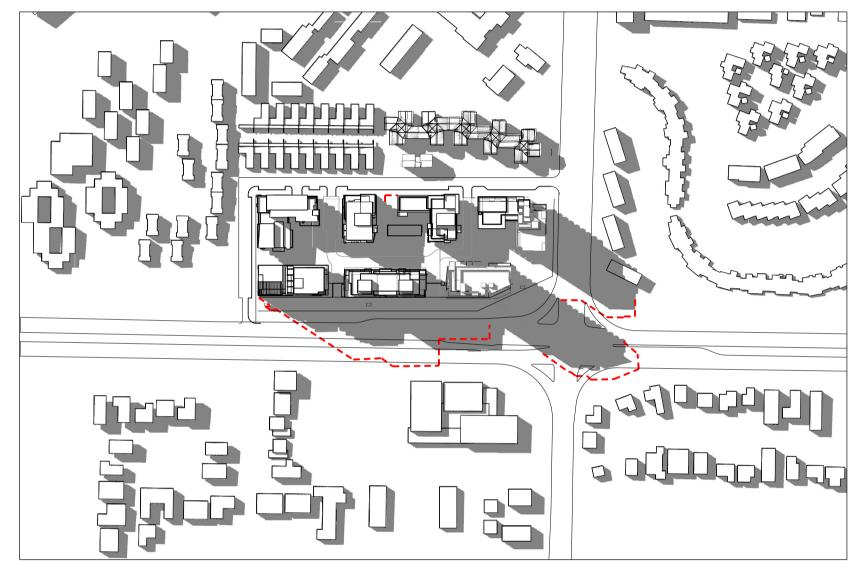
WINTER SOLSTICE 10AM JUNE 21



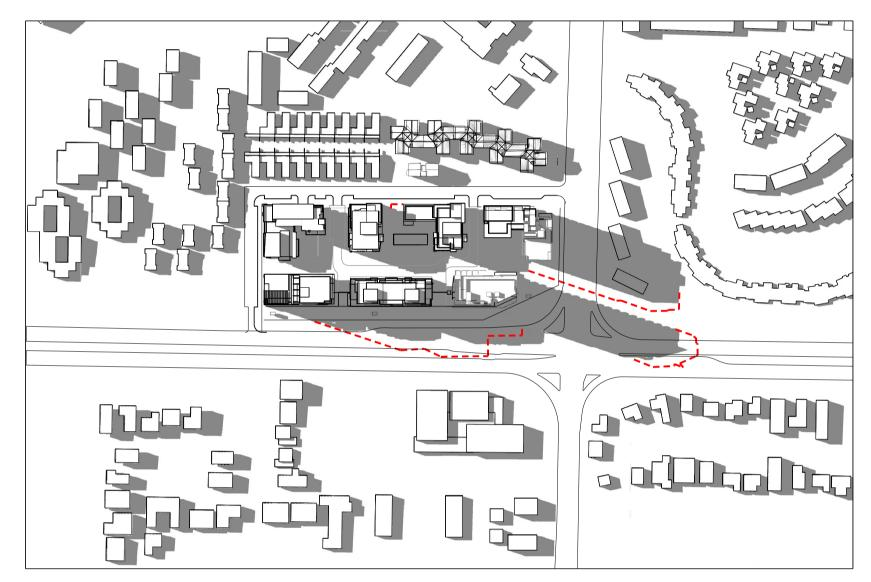
WINTER SOLSTICE 11AM JUNE 21



WINTER SOLSTICE 12 NOON JUNE 21



WINTER SOLSTICE 1PM JUNE 21



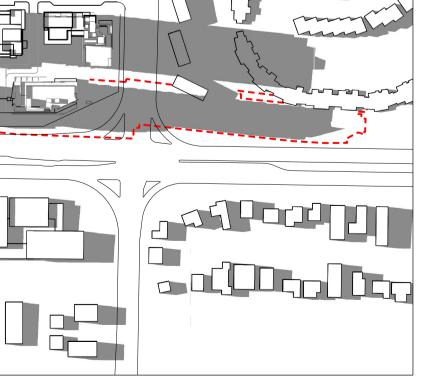
WINTER SOLSTICE 2PM JUNE 21

----- INDICATES WHERE ORIGINAL



WINTER SOLSTICE 3PM JUNE 21

Site Location Plan





79 Myrtle Street Chippendale NSW 2008 AUSTRALIA ph +61 2 9311 8222 fx +61 2 9311 8200 ABN 53 003 782 250 MACQUARIE VILLAGE 110-114 HERRING ROAD MACQUARIE PARK

SHADOW DIAGRAMS WINTER SOLSTICE JUNE 21

DA3600

PART 3A SHADOWLINE

DIFFERS FROM AMENDED SUBMISSION

No Date Description A 21.01.11 PART 3A SUBMISSION B 09.12.11 PREFERRED PROJECT

Do not scale drawings. Use figured dimensions only. Check & verify levels and dimensions on site prior to the commencement of any work, the preparation of shop drawings or the fabrication of components. C 24.02.12PREFERRED PROJECT This drawing is the copyright of Allen Jack + Cottier Architects and is protected under the Copyright Act 1968. Do not alter, reproduce or transmitt in any form, or by any means without the express permission of Allen Jack + Cottier Architects.

Ver App'd

STAGE 1 BUILDINGS SHADED Nominated Architects: Michael Heenan 5264, Peter Ireland 6661, Reginald Smith 3312

EPPING ROAD

Proj No. 10_030